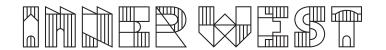
Questions



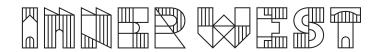
1. Make a list all 47 sources of evidence and indicate what type of source it is and if it is a primary or secondary source.

Date (if Known)	Source type (photo, newspaper, advertisement, etc)	Primary or secondary source

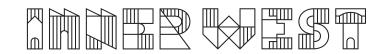
Date (if Known)	Source type (photo, newspaper, advertisement, etc)	Primary or secondary source

2. Now put these sources into chronological order from the most recent to the earliest source.

Order	Date	Source
1		
2		
3		
4		
5		
6		
7		
8		
9		
0		
11		
12		
13		



Order	Date	Source
14		
15		
16		
17		
18		
19		
20		
21		
22		
23		
24		
25		
26		
27		
28		
29		
30		
31		
32		
33		
34		
35		
36		
37		
38		
39		
40		
41		
42		
43		
44		
45		
46		
47		



Questions 3 - 21

(include relevant source numbers to support your answer)

3. What evidence is there of Aboriginal people in the Cooks River area before European occupation?

4. What resources were available in the vicinity of Marrickville Metro and the Cooks River area prior to European occupation?

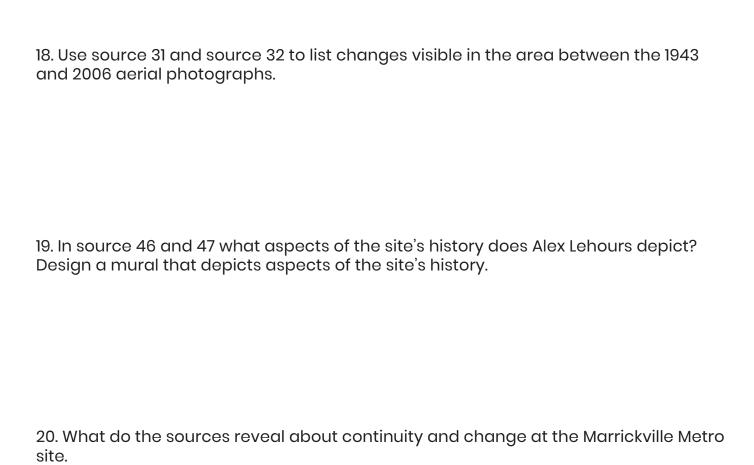
5. What evidence is there for agriculture on the site?

6. What evidence is there for brick making on the site?

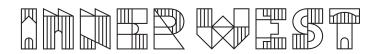
7. When was Gumbramorra Swamp drained?

8. Who was Robert Koll and what did he do?
9. What goods did Davenport and Alcock manufacture?
10. When did Shelleys Cordial Factory operate at the site?
11. What evidence is there for women working in Vicars Woollen Mills?
12. What did Vicars Woollen Mill supply the government with in World War I and World War II?

13. What evidence is there for post 1945 migration and changes in the population of Marrickville?
14. What would the site have looked like in 1787?
15. What would the site have looked like in 1838?
16. What would the site have looked like in 1890?
17. What industries operated on the site from when James Waine received his land grant in 1795 until the 1970s?



Marrickville Metro Site Study: Questions on evidence



21. Imagine the site of the Marrickville Metro in 30 years' time, draw/design your imaginary site. (think about changes over time)



Optional site visit

Use the sketch plan below to mark and label where there are remains of earlier buildings at the Marrickville Metro shopping complex today?

